TONIGHT'S AGENDA

Welcome to Palisade &

Introductions

LandmarksPeachesIrrigationMiningMineHistoryQ & A!



Bonus Fun Facts

Why is it called... The Grand Valley? Grand Junction? Palisade?

LANDMARKS Photo taken from the Palisade Rim Trail

Colorado National Monument (to the west)

The Grand Mesa (to the east)

Mt. Lincoln

Mt. Garfield

Kiver

The Bookcliffs / Palisades (to the north)

Basecam ОТ

BONUS: FINDING YOUR BEARINGS

Riverbend Park

"Bend in the River"

Photo was taken prior to 1915

Fun Fact: The 4th Street Bridge was built in 1909. It was removed & moved to Meeker in 1956.

(Modern Day Bridge on Hv

To Basecamp

Kluge deadends into First

Street

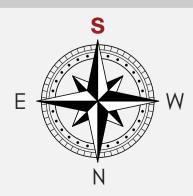
Photo Credit: Palisade Historical Society

Fun Fact: Herman Kluge (pronounced KLOO-ghee) was our first mayor.

ailroad Tracks

First Street

Fun Fact: A lot of photos of Palisade have South at the top.




ORCHARDS

Photo Credit: Palisade Historical Society

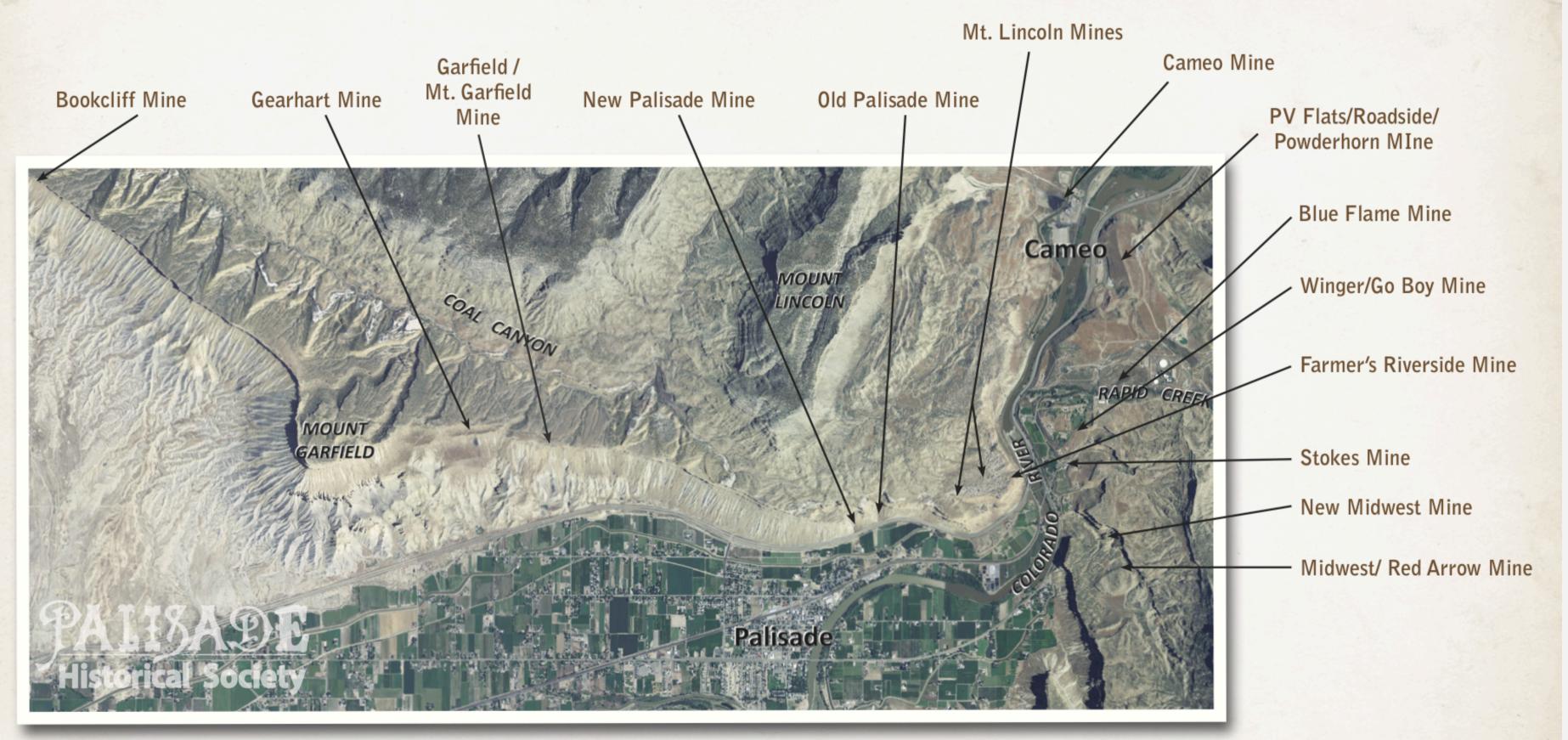


IRRIGATION

Photo courtesy Roberta Nelson



COAL MINES NEAR PALISADE



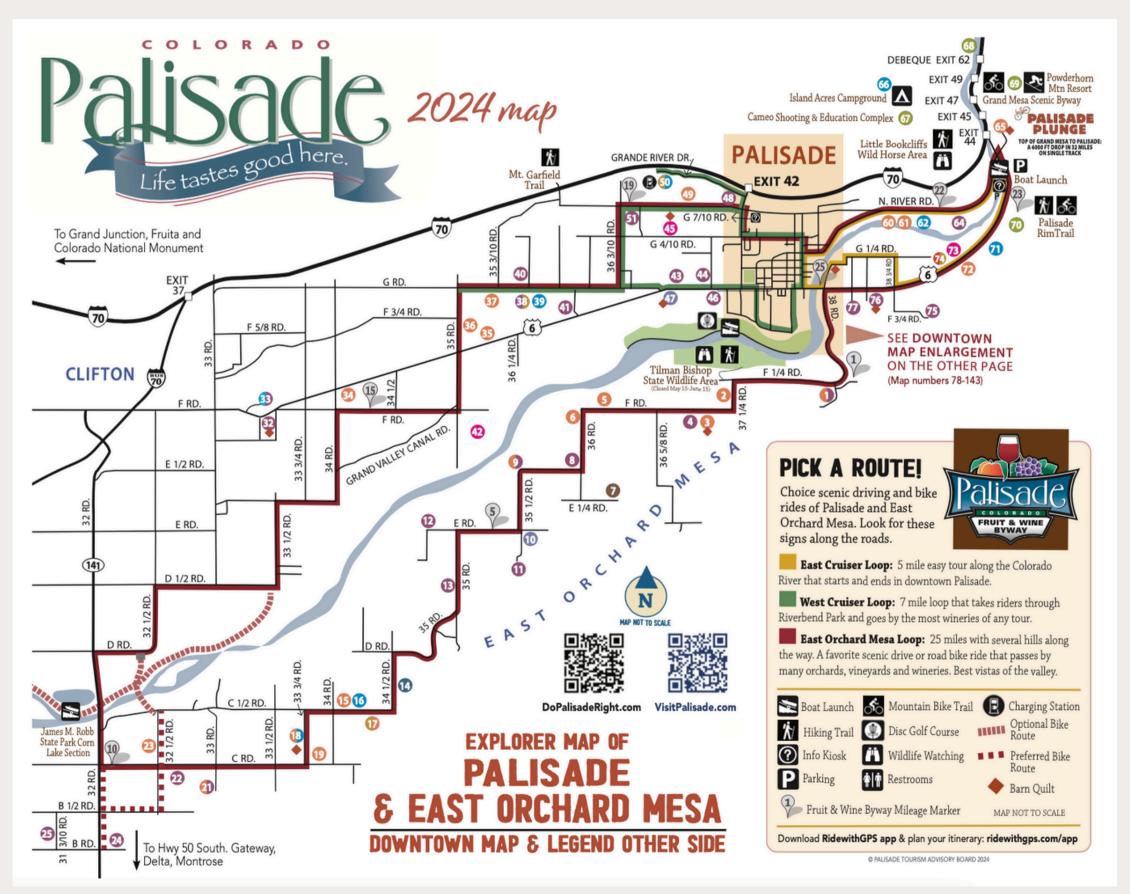
(Courtesy of the U.S. Geological Survey)



DISPLAY HERE AT BASECAMP

Devil's Slide created to move coal from the Mt. Lincoln upper mine edit: Museums of Western Colorado, Marie Tipping Archives, Palisade Library Collection, Courtesy of the Palisade Historical Society)

WINERIES




BONUS HISTORICAL SIDE NOTE

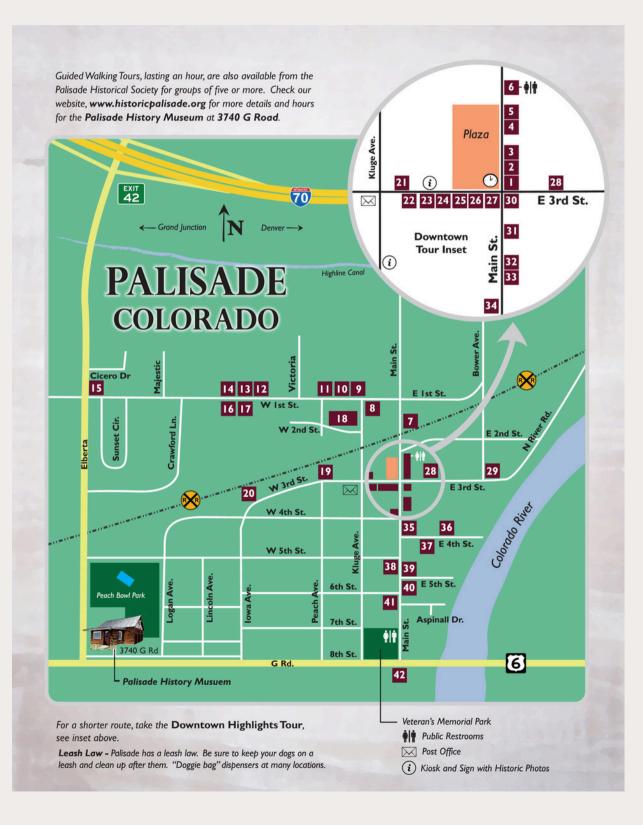
1904 – Palisade Founded What do these dates represent? 1909 1916 1920–33

HISTORICPALISADE.ORG





WALKING TOUR





FREE ADMISSION TO THE MUSEUM



PALISADE HISTORY MUSEUM HOURS

TUESDAY 10AM - 2PM **THURSDAY 10AM - 2PM** FRIDAY 10AM - 2PM SATURDAY 10AM - 2PM

THANK YOU!





